# THE CARIBBEAN COASTAL MARINE PRODUCTIVITY PROGRAM (CARICOMP)

# **CARICOMP**§

Pedro M. Alcolado, Gerard Alleng, Kurt Bonair, David Bone, Kenneth Buchan, Phillippe G. Bush, Kalli De Meyer, Jorge R. Garcia, Jaime Garzón-Ferreira, Peter M.H. Gayle, Donald T. Gerace, Francisco X. Geraldes, Eric Jordán-Dahlgren, Björn Kiferve, Eduardo Klein, Karen Koltes, Richard S. Laydoo, Dulcie M. Linton, John C. Ogden, Hazel A. Oxenford, Christoph Parker, Pablo Penchaszadeh, Leon P.P.J. Pors, Javier Ramírez-Ramírez, Francisco Ruiz-Rentería, Joseph D. Ryan, Struan R. Smith, John Tschirky, Ramon Varela, Susan Walker, Ernesto Weil, William J. Wiebe, Jeremy D. Woodley and Joseph C. Zieman

#### ABSTRACT

CARICOMP is a regional scientific program to study land-sea interaction processes in the Caribbean coastal zone. It has been collecting data since 1992, when a Data Management Centre was established at the University of the West Indies in Jamaica. Initially it focuses on documenting the structure and productivity of major coastal communities (mangrove forests, seagrass meadows and coral reefs) at relatively undisturbed sites in diverse physical settings. Second, by regular recording of physical and biological parameters, it monitors for change, seeking to distinguish natural from anthropogenic disturbance. Third, it constitutes a regional network of observers, able to collaborate on studies of region-wide events. Examples are presented of the diverse data sets collected by the Program.

The shallow waters of the Caribbean Sea are typically clear and blue, devoid of nutrients and biologically unproductive. The productivity of island coastal waters depends largely upon primary productivity within mangrove forests, seagrass meadows and coral reefs, where nutrients, although to some extent conserved, are primarily derived from the land. Other major sources of nutrients for coastal productivity, especially near the continents, are upwellings and rivers. But Caribbean coastal zones occupy diverse geographic settings ranging from continental margins to low islands, far offshore, and ranging across many separate nations. Generally the three systems, mangroves, seagrasses and coral reefs, are studied by different sets of scientists, who work independently of one another. In 1982, UNESCO sponsored a multi-national workshop on interactions between the three systems in the Caribbean. This led to a workshop in 1985 on Caribbean coastal marine productivity, at which the idea of CARICOMP was born (CARICOMP, 1997a). It was to be a region-wide program to measure the productivity of the major ecosystems, across a diversity of locations, using identical methods, in order to understand regional variation in primary productivity, the basis for coastal fisheries. At the same time, it would develop studies on the ecological functions of the three systems, particularly their roles in modulating the impacts of land and sea upon each other.

For the next 4 yrs a Steering Committee met annually, with the support of UNESCO, trying to raise a large sum to operate the program, but without success. In 1989, it was

<sup>&</sup>lt;sup>§</sup>This paper was edited for the CARICOMP Site Directors and members of the Steering Committee, who were responsible for the collection and interpretation of the data, by J. D. Woodley and D. M. Linton. It should be cited as CARICOMP (2001), and is based on data collected up to 1997.

Country	Institution	Location	Date of 1st
			activity
Bahamas	Bahamian Field Station	San Salvador	1994
Barbados	Bellairs Research Institute	Bellairs	1993
Belize	University College of Belize	Turneffe Atoll	1996
	Smithsonian Institution	Carrie Bow Cay	1993
Bermuda	Bermuda Biological Station	North rim	1992
Bonaire	Bonaire Marine Park	Barcadera	1994
Cayman Is.	Dept. of Environment	Andes, Pinnacle	1995
Colombia	INVEMAR	Chengue Bay	1993
Cuba	Instituto de Oceanología	Cayo Coco	1994
Curaçao	Curaçao Underwater Park	Spanish Water	1994
Dominican Republic	U. Autónoma de Santo Domingo	Parque del Este	1994
Jamaica	Discovery Bay Marine Lab.	West Fore-reef	1993
Mexico	U. Nacional Autónoma de México	Puerto Morelos	1993
Nicaragua	MARENA	Great Corn Is.	1993
Puerto Rico	University of Puerto Rico	La Parguera	1994
Saba	Saba Marine Park	Ladder Bay	1993
Trinidad & Tobago	Institute of Marine Affairs	Buccoo	1994
Venezuela	Universidad Simón Bolívar	Morrocoy	1994
	EDIMAR	Margarita Is.	1992
New Sites (1998)			
Colombia	CORALINA	San Andrés Is.	1998
Costa Rica	Universidad de Costa Rica	Cahuita	1999
Honduras	Estación de Investigaciones	Cayos Cochinos	
Jamaica	CCAMF	Portland Bight	
	Montego Bay Marine Park	Montego Bay	
Panama	Smithsonian Institution	Bocas de Toro	1999
United States	Florida Institute of Oceanography	Florida Keys	

Table 1. CARICOMP institutions and their monitoring sites.

decided that the program should be started anyway, using whatever resources participating institutions could contribute. An affordable minimum set of physical and biological observations, was agreed upon at a workshop in 1990. Data collection began in 1992, after establishment of the CARICOMP Data Management Centre (now part of the Caribbean Coastal Data Centre) at the Centre for Marine Sciences, University of the West Indies, in Jamaica.

CARICOMP originally planned to collect information in 'pristine' locations in order to understand the natural systems and to provide baselines for the study of those that had suffered human disturbance. It was soon apparent that, while some locations had suffered less disturbance than others, nowhere was pristine. Indeed, there was concern everywhere about the degradation of natural habitats due to human activities. More understanding of natural variability will facilitate the recognition of anthropogenic changes. Therefore, another important role for the Program is the detection of changes by routine monitoring. Further, the network of institutions is able to carry out additional surveys, coordinated through the Data Management Centre, in response to region-wide events.

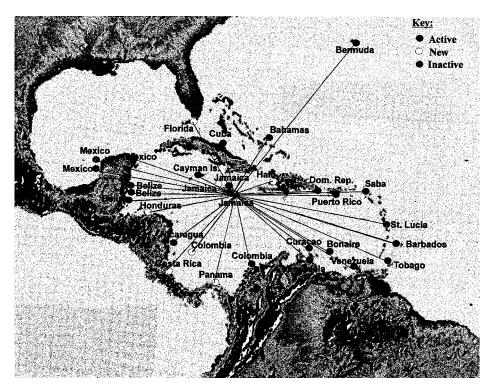


Figure 1. Map of the Caribbean showing CARICOMP monitoring sites.

# **CARICOMP** INSTITUTIONS

Initially, institutions participating in CARICOMP were all members of the Association of Marine Laboratories of the Caribbean, but now they include Marine Parks and NGOs (Table 1). Although external funds helped to establish and operate the network, there has been little money to support the fieldwork of the participating institutions. Therefore, the program has been maintained on a voluntary basis by the institutions themselves. Each institution signs a Memorandum of Understanding with CARICOMP in which it undertakes to complete the CARICOMP protocols to the best of its ability but, inevitably, they differ in the extent to which they have been able to do so. Meanwhile, CARICOMP funds have been used to convene annual workshops of participating scientists, for training and bilingual discussion of methods and results. Some lessons learned during the first 5 yrs operation of the program have been summarized by Woodley (1999).

# CARICOMP SITES

The study areas encompass high and low islands, upstream or downstream in the Caribbean Current; continental margins; windward and leeward exposures; high and low rainfall rates; high and low latitudes; differing frequencies of exposure to hurricanes, etc. (Fig. 1; Kjerfve, 1998). Each study site incorporates mangrove forests, seagrass beds and coral reefs, located along a land-sea transect to the extent that it is possible (CARICOMP

## Table 2. The CARICOMP Level One monitoring methods.

# PHYSICAL MEASUREMENTS

Daily lab measurements: Max/min temperatures, and rainfall Weekly habitat measurements: Sea temperature, salinity, turbidity at mangrove, seagrass and coral reef sites. Temperature measurements are now also being made using automated submersible recorders.

### MANGROVES

Red mangrove forest structure: tree location, diameter and height within three 10 × 10 m plots Mangrove seedling/sapling biomass and productivity Mangrove seedling and sapling biomass coefficient Mangrove surface litter—initial Mangrove litterfall—monthly Mangrove interstitial water salinity—monthly

#### SEAGRASSES

Seagrass biomass measurements from core samples *Thalassia* (turtlegrass) growth measurements *Thalassia* leaf area index (LAI)

CORAL REEFS (All surveys in mixed zone, c. 10 m depth)

Coral reef chain transects:  $2 \times 5$ , 10 m long Coral reef gorgonian transects:  $2 \times 5$ , 10 m long Coral reef urchin transects:  $2 \times 5$ ,  $10 \times 1$  m

Level Two, 1998

Visual census of coral reef fishes (using the AGRRA protocol) Biomass of macroalgae on coral reef transects Disease survey (back-reef and two fore-reef depths)

1997b). The initial aim is to collect base-line information: we recognize that nowhere is pristine, but CARICOMP sites are located in relatively undisturbed areas.

# CARICOMP DATA

Because of limited resources, CARICOMP institutions agreed on a relatively small set of necessary but affordable monitoring protocols, known as Level One, so that each site is studied with identical methods, timing and units (Table 2). These protocols include measures of physical variables; of biomass and productivity of mangroves and seagrasses; but only the relative abundance of benthic organisms in coral reef communities. Details are given in the Methods Manual, which is available on the CARICOMP web site (http:// /www.uwimona.edu.jm/centres/cms/caricomp). Some further methods, known as Level Two, were introduced in 1998 (Table 2). Data are entered into spreadsheets and transmitted to the Data Management Centre. Annual summaries are distributed and published (UNESCO, 1998), and the coral reef data are sent to REEFBASE. In this way, the Program has initiated the Global Coral Reef Monitoring Network (GCRMN) in the Carib-

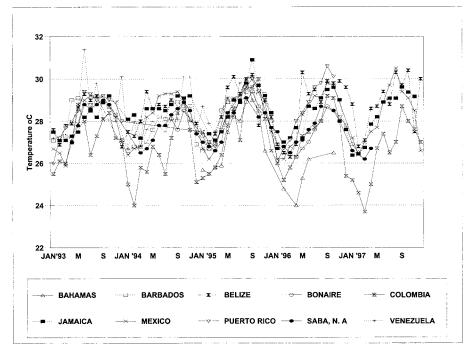


Figure 2. Monthly means of weekly seawater temperature at coral reef sites.

bean. The whole data set is maintained in a relational database (Microsoft Access) which will be accessible for queries on the web site. Papers based on the first 3 yrs of data were published in the Proceedings of the 8th International Coral Reef Symposium, held in Panama in 1996 (CARICOMP 1997a–g; Nagelkerken et al., 1997). Other publications that use CARICOMP data, or have been facilitated by CARICOMP, are listed at the end of this article. Here we present some illustrative examples of local or regional data sets obtained by CARICOMP.

SEA SURFACE TEMPERATURES 1993–1997.—Sea temperature data were collected from each of the three main habitats both manually (once per week, Table 2) and by automatic data loggers. Weekly data from coral reefs are plotted here as monthly averages (Fig. 2). In 1995, late summer temperatures were generally higher than in previous years (CARICOMP, 1997d), and coral bleaching was reported from most Caribbean reefs (CARICOMP, 1997g).

CORAL REEF COMMUNITY COMPOSITION AT CARICOMP SITES, 1993–1997.—Coral reef community composition was measured at two sets of five permanent 10 m transects (on fore-reefs at about 10 m depth), by a chain method (CARICOMP, 1997c). Presented here are data from all sites that have made at least one repeat survey (Fig. 3). They are arranged in order of highest initial coral cover. Permanent repeated chain transects have fairly high precision: sampling was shown (for Bermuda) to reliably detect about 4% change (Green and Smith, 1997). Many Caribbean coral reefs had suffered declines in coral abundance before CARICOMP monitoring began, due to coral diseases, hurricane




Figure 3. Percent cover by category on coral reefs at CARICOMP sites, 1993–1997.

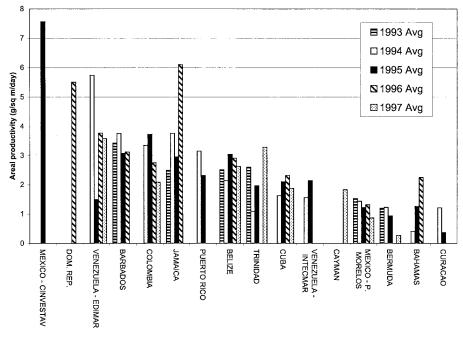


Figure 4. Areal productivity of seagrass at CARICOMP sites, 1993–1997.

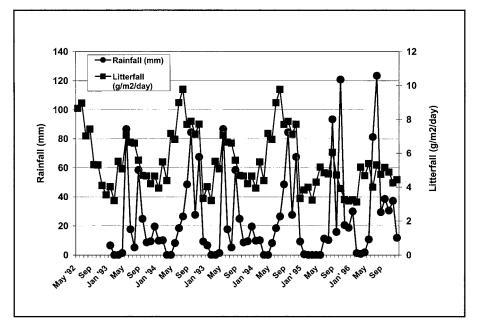


Figure 5. Rainfall, and red mangrove litterfall, Margarita Is., Venezuela (1992–1996).

damage, and algal overgrowth following the mass mortality of *Diadema* in 1983. A few reefs have shown declines since then, but most show little change.

SEAGRASS PRODUCTIVITY.—The areas selected for study of seagrasses were those where turtle grass (*Thalassia testudinum*) was best developed. Its productivity was measured by punching holes through the shoots with a hypodermic needle, and measuring leaf growth after 10–14 d (CARICOMP, 1997e). Productivity per unit area (Fig. 4) shows a wide range, highest in the Celestun Lagoon, Mexico. Among the other sites, there is a tendency for higher rates to be found adjacent to high islands or continents, lower rates near low islands.

PRODUCTIVITY OF THE RED MANGROVE (*RHIZOPHORA MANGLE*).—The weight of fallen leaves, captured on a monthly basis, is the primary measure of mangrove productivity (CARICOMP 1997f). Detritus derived from leaf litter is the main route by which mangroves contribute to downstream habitats. There is a marked seasonal cycle in production, here illustrated with data from Isla Margarita, Venezuela (Fig. 5), which may be related to both temperature and rainfall.

UNUSUAL EVENTS CAPTURED BY ROUTINE MONITORING.—Routine monitoring provides a baseline reference for changes, some of which may be large and unexpected. One example is the mass mortality of corals at Playa Caimán, Morrocoy, Venezuela early in 1996 (Fig. 6). This was due to an upwelling of nutrient-rich water during a period of calm weather (Laboy-Nieves et al., in prep.). Another example is the increase in abundance of the sea-urchins *Echinometra viridis* and *Tripneustes ventricosus* on the fore-reef at Discovery Bay, Jamaica, in 1997 (Fig. 7; Woodley et al., 1999).

MONITORING OF REGIONAL EVENTS.—The CARICOMP network is able to collaborate in monitoring region-wide events and reported on two of them in the Panama Symposium.

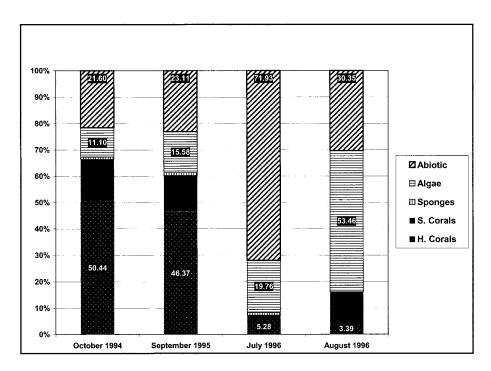


Figure 6. Changes in % cover by category on coral reefs at Playa Caimán, Morrocoy, Venezuela.

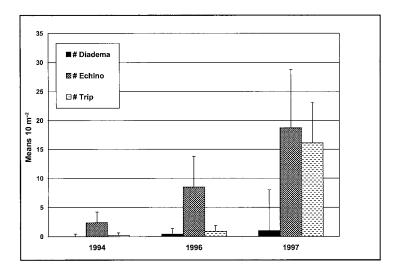


Figure 7. Abundance of sea urchins at 8 m depth on the fore-reef at Discovery, Jamaica.

Data were presented from 19 countries on the coral bleaching event of 1995–96, showing that it was most extensive in the center and west of the region, but only slight in the Lesser Antilles and Bermuda. Perhaps more important, the consequent mortality was estimated at eight sites. For *Montastraea annularis*, this ranged from 1.7 to 30%, 6 mo after the onset of bleaching (CARICOMP, 1997g). Also in 1995, data were collected from 24 locations on the health of the common seafans, *Gorgonia* spp. These documented the spread of recent mortality, due to infection by the terrestrial fungus *Aspergillus* sp., which was prevalent throughout the Caribbean, with the apparent exception of areas in Colombia and southern Central America where populations had not recovered from similar epidemics in the 1980s, and locations in the West where populations were still healthy. This pattern was consistent with the hypothesis of origin from riverine discharges and spread by prevailing currents (Nagelkerken et al., 1997).

WORK WITH COASTAL HUMAN COMMUNITIES.—CARICOMP has collected preliminary data on the use of coastal resources by people living near the study sites. At some sites (Discovery Bay and Portland Bight, Jamaica; La Parguera, Puerto Rico; Buccoo Reef, Trinidad & Tobago; Moroccoy, Venezuela), members are engaged in community development work, facilitating local management of coastal resources, especially fish stocks. These activities were described and discussed at a recent workshop (UNESCO, in prep.).

#### ACKNOWLEDGMENTS

CARICOMP has, since its conception in 1985, been a program of UNESCO: first in COMAR, now in CSI (Environment and Development in Coastal Regions and Small Islands). Funding for training workshops, equipment, the Data Management Centre and annual workshops has also been provided by the National Science Foundation; the MacArthur Foundation; and the Coral Reef Initiative of the U.S. Dept. of State. Monitoring work is maintained by all the participating institutions (Table 1). The program is administered by the Florida Institute of Oceanography, University of South Florida. To all, we are very grateful. This paper was edited for CARICOMP by J. D. Woodley and D. M. Linton (Centre for Marine Sciences, University of the West Indies).

### LITERATURE CITED

- Alcolado, P. M., R. Claro, G. Menéndez and B. Martinez-Daranas. 1997. General status of Cuban coral reefs. Proc. 8th Int'l. Coral Reef Symp. 1: 341–344.
- CARICOMP. 1997a. Caribbean Coastal Marine Productivity: a research and monitoring network of marine laboratories, parks and reserves. Proc. 8th Int'l. Coral Reef Symp. 1: 641–646.

\_\_\_\_\_\_. 1997b. Physiography and setting of CARICOMP sites: a pattern analysis. Proc. 8th Int'l. Coral Reef Symp. 1: 647–650.

\_\_\_\_\_\_. 1997c. CARICOMP monitoring of coral reefs. Proc. 8th Int'l. Coral Reef Symp. 1: 651–656.

. 1997d. Meteorological and oceanographic characterization of coral reef, seagrass and mangrove habitats in the Wider Caribbean. Proc. 8th Int'l. Coral Reef Symp. 1: 657–662.

\_\_\_\_\_. 1997e. Variation in ecological parameters of *Thalassia testudinum* across the CARICOMP network. Proc. 8th Int'l. Coral Reef Symp. 1: 663–668.

\_\_\_\_\_. 1997f. Structure and productivity of mangrove forests in the Greater Caribbean region. Proc. 8th Int'l. Coral Reef Symp. 1: 669–672.

\_\_\_\_\_. 1997g. Studies on Caribbean coral bleaching 1995-96. Proc. 8th Int'l. Coral Reef Symp. 1: 673-678.

- Co-chairmen of the Steering Committee, CARICOMP. <u>1994. Coral reef catastrophe. Science 266:</u> 1931.
- Diaz-Pulido, G. and J. Garzón-Ferreira. 1997. Seasonal variation of algal cover in rocky coral reefs of the Tayrona Park, Colombian Caribbean. Abstr. Amer. Zool. 37(5): 35A.
- Garzón-Ferreira, J. 1997. Arrecifes coralinos: un tesoro camino a la extinción? Colombia: Ciencia y Tecnología 15(1): 11–19.

, \_\_\_\_\_, D. L. Gil, M. F. Gil, Ana M. González, C. Bohórquez and F. Zapata. 1999. Launching SIMAC: the national monitoring system for the coral reefs of Colombia. Abstr. Int'l. Conf. Scientific Aspects of Coral Reef Assessment, Monitoring and Management, NCRI. Nova Southeastern Univ., Ft. Lauderdale.

- Green, R. and S. R. Smith. 1997. Sample program design and environmental impact assessment on coral reefs. Proc. 8th Int'l. Coral Reef Symp. 2: 1459–1464.
- Ledgister, R., D. M. Linton and J. D. Woodley 1997. Use of spreadsheet templates for general dataentry and their subsequent integration into the database system. Proc. 8th Int'l. Coral Reef Symp. 2: 1565–1568.
- Nagelkerken, I., K. Buchan, G. W. Smith, K. Bonair, P. Bush, J. Garzón-Ferreira, L. Botero, P. Gayle, C. Heberer, C. Petrovic, L. Pors and P. Yoshioka. 1997. Widespread disease in Caribbean sea fans: I. Spreading and general characteristics. Proc. 8th Int'l. Coral Reef Symp. 1: 679–682.

\_\_\_\_\_, C. D. Harvell, C. Heberer, K. Kim, C. Petrovic, L. Pors and P. Yoshioka. <u>1997. Wide-spread disease in Caribbean sea fans: II. Patterns of infection and tissue loss. Mar. Ecol. Prog.</u> Ser. 160: 255–263.

- Ogden, J. C. 1987. Cooperative coastal ecology at Caribbean marine laboratories. Oceanus 30(4): 9–14.
- UNESCO. 1998. CARICOMP Caribbean coral reef, seagrass and mangrove sites. Coastal regions and small island papers 3. UNESCO, Paris, xiv + 345 p.
- Rodríguez-Ramirez A., J. Garzón-Ferreira and J. Nivia-Ruiz, 1998. Cinco años de monitoreo CARICOMP en Colombia. II. Variables estructurales y funcionales en arrecifes coralinos, pastos marinos y manglares. Resúmenes XI seminario nal. política, ciencia y tecnol. mar, CCO, Bogotá: 43.
- Smith, S. R., L. M. Grayston, A. M. Stanley, G. Webster and S. A. McKenna, 1999. CARICOMP coral reef monitoring: a comparison of continuous intercept chain and video transect techniques in press. Abstr. Int'l. Conf. Scientific Aspects of Coral Reef Assessment, Monitoring and Management, NCRI. Nova Southeastern Univ., Ft. Lauderdale.

and J. C. Ogden; eds. 1994. Status and recent history of coral reefs at the CARICOMP network of Caribbean marine laboratories. Pages 73–79 *in* R. N. Ginsburg, Compiler. Proc. Colloq. global cspects of coral Reefs: health, hazards and history. RSMAS, University of Miami.

Woodley, J. D. 1999. Establishment of coastal ecosystem monitoring programmes: lessons learned by CARICOMP. pages 327–328 in I. Dight, R. Kenchington and J. Baldwin, eds. International Tropical Marine Environmental Management Symposium 1998, Great Barrier Reef Marine Park Authority.

, K. De Meyer, P. Bush, G. Ebanks-Petrie, J. Garzón-Ferreira, E. Klein, L. P. J. J. Pors and C. M. Wilson 1997. Status of coral reefs in the South Central Caribbean. Proc. 8th Int'l. Coral Reef Symp. 1: 357–362.

\_\_\_\_\_, P. M. H. Gayle and N. Judd. <u>1999</u>. Sea-urchins exert top-down control of macroalgae on Jamaican coral reefs (2). Coral Reefs 18: 193.

\_\_\_\_\_\_ and A. Rodríguez-Ramirez. 1998. Cinco años de monitoreo CARICOMP en Colombia. I. Generalidades y variables fisicoquímicas. Resúmenes XI semin. nal. política, ciencia y tecnol. mar, CCO, Bogotá: 41.

#### CARICOMP

Addresses: (P.M.A) Instituto de Oceanología, Ministerio de Ciencia, Tecnología, y Medio Ambiente, Avenue Ira No. 18406, Rpto. Flores, Playa, CP 12100, Ciudad de la Habana, Cuba. (G.A., K.B., R.S.L.) Institute of Marine Affairs, PO Box 3160, Carenage, Trinidad & Tobago. (D.B.) Departamento de Biología de Organismos, Universidad Simón Bolívar, AP 89000, Caracas 1080, Venezuela. (D.B., E.K., P.P.) Instituto de Tecnología y Ciencias Marinas (INTECMAR), Universidad Simón Bolívar, AP 89000, Caracas 1080, Venezuela. (K.B., S.W) Saba Marine Park, Saba Marine Park, Fort Bay, P.O. Box 18, The Bottom, Saba, Netherlands Antilles. (P.G.B) Protection and Conservation Unit, Department of the Environment, P.O. Box 486 GT, Grand Cayman, B.W.I. (K.D.M.) Bonaire Marine Park, P.O. Box 368, Bonaire, Netherlands Antilles. (J.R.G., E.W.) Department of Marine Sciences, University of Puerto Rico, Isla Magüeves Laboratories, La Parguera, P.O. Box 908, Lajas, Puerto Rico 00667 (J.G.-F.) Instituto de Investigaciones Marinas y Costeras (INVEMAR), Apartado 1016, Santa Marta, Colombia. (P.M.H.G) Discovery Bay Marine Laboratory, P.O. Box 35, Discovery Bay, StAnn, Jamaica. (D.T.G.) Bahamian Field Station, San Salvador, Bahamas. (F.X.G.) Centro de Investigaciones de Biología Marina (CIBIMA), Universidad Autónoma de Santo Domingo, Dominican Republic. (E. J.-D., F.R.-R.) Estación Puerto Morelos, Instituto de Ciencias del Mar y Limnología, Universidad Nacional Autónoma de México, AP 1152, Cancún 77500, Quintana Roo, Mexico. (B.K.) Marine Science Program, Department of Geological Sciences; and Belle W. Baruch Institute for Marine Biology and Coastal Research, University of South Carolina, Columbia, South Carolina 29208 (E.K., P.P) Departamento de Estudios Ambientales, Universidad Simón Bolívar, AP 89000, Caracas 1080, Venezuela. (K.K., J.T.) Caribbean Coral Reef Ecosystem Program, Smithsonian Institution, Washington, DC 20560. (K.K.) Biological Resources Division, U.S. Geological Survey, Department of the Interior, MS-301, 12201 Sunrise Valley Drive, Reston, Virginia 20192 (D.M.L., J.D.W.) Centre for Marine Sciences, University of the West Indies (Mona), Kingston 7, Jamaica. (J.C.O.) Florida Institute of Oceanography, 830 First Street South, St. Petersburg, Florida 33701 (H.A.O., C.P.) Bellairs Research Institute, McGill University, Holetown, St James, Barbados; and Marine Resource and Environmental Management Programme, University of the West Indies, Cave Hill, Barbados. (L.P.P.J.P.) Stinapa Foundation; and Carmabi Foundation, Piscadeerabai z/n, P.O. Box 2090, Curaçao, Netherlands Antilles. (J.R.R.) Centro de Investigación y de Estudios Avanzados (CINVESTAD), IPN Unidad Mérida, Carr. Ant. A Progreso km 6, AP 73, CORDEMEX CP 97310, Mérida, Yucatán, Mexico, (J.D.R.) Centro de Investigación y Documentación de la Costa Atlántica, AP 42, Bluefields, Nicaragua; and Corn Islands Environmental Education Foundation, Office of the Mayor, Corn Island, Nicaragua. (S.R.R.) Bermuda Biological Station for Research, Inc., 17 Biological Lane, Ferry Reach, St George, Bermuda GE01. (J.T.) The Nature Conservancy, Latin American and Caribbean Division, 1815 North Lynn, Arlington, Virginia 22209. (R.V.) Estación de Investigaciones Marinas de Margarita (EDIMAR), Fundacion La Salle de Ciencias Naturales, AP 144, Porlamar 6301-A, Isla de Margarita. Venezuela. (W.J.W.) Dept. of Microbiology, University of Georgia, Athens, Georgia 30602. (J.C.Z.) Department of Environmental Sciences, University of Virginia, Charlottesville, Virginia 22901. CORRESPONDING AUTHOR: (D.M.L.) Caribbean Coastal Data Centre, Centre for Marine Sciences, University of the West Indies (Mona), Kingston 7, Jamaica. *E-mail:* <*dmlinton@uwimona.edu.jm*>.